



Available online at www.sciencedirect.com



Palaeoworld

Palaeoworld 23 (2014) 187-199

www.elsevier.com/locate/palwor

The non-avian theropod track *Jialingpus* from the Cretaceous of the Ordos Basin, China, with a revision of the type material: Implications for ichnotaxonomy and trackmaker morphology

Li Da Xing^{a,*}, Martin G. Lockley^b, Hendrik Klein^c, Gerard D. Gierliński^{d,e}, Julien D. Divay^f, Song Mei Hu^g, Jian Ping Zhang^a, Yong Ye^h, Yi Ping Heⁱ

^a School of the Earth Sciences and Resources, China University of Geosciences, Beijing 100083, China
^b Dinosaur Trackers Research Group, University of Colorado Denver, PO Box 173364, Denver, CO 80217, USA
^c Saurierwelt Paläontologisches Museum, Alte Richt 7, D-92318 Neumarkt, Germany
^d JuraPark, ul. Sandomierska 4, 27-400 Ostrowiec Świętokrzyski, Poland
^e Polish Geological Institute, Rakowiecka 4, 00-975 Warszawa, Poland
^f Department of Biological Sciences, University of Alberta, 11455 Saskatchewan Drive, Edmonton, Alberta T6G 2E9, Canada
^g Shaanxi Provincial Institute of Archaeology, Xi'an 710054, China
^h Zigong Dinosaur Museum, Zigong 643013, Sichuan, China
ⁱ Xunyi Museum, Xianyang 711300, China

Received 19 February 2013; received in revised form 15 November 2013; accepted 16 December 2013 Available online 27 December 2013

Abstract

Deposits from the Ordos Basin of mid-western China are rich in body fossils and ichnofossils of Early Cretaceous vertebrates. Thousands of Early Cretaceous sauropod, theropod and bird tracks described since 1958 have been found at several localities in the basin. We report two new sites (Dijiaping and Bawangzhuang) in the Luohe Formation of the Ordos Basin, Shaanxi Province, which contain small theropod footprints that are here referred to the ichnogenus *Jialingpus*. The assignment is based on pad configurations including (1) the large metatarsophalangeal area positioned in line with the axis of digit III, (2) the subdivision of this part into a small pad behind digit II, which in some specimens is close to the general position of the hallux (digit I), and a large metatarsophalangeal pad behind digit IV, and (3) a distinct inter-pad space between metatarsophalangeal pads and proximal phalangeal pads of digits II and III. We re-describe the type material of the type ichnospecies *Jialingpus yuechiensis* from the Upper Jurassic Penglaizhen Formation of Sichuan Province, proposing a largely amended diagnosis for this ichnotaxon. The presence of a digit I trace in the holotype, indicating a relatively long hallux, and the large metatarsophalangeal area positioned in line with digit III distinguishes *Jialingpus* from the ichnogenus *Grallator* and similar tracks that all lack these features. The only difference between *Jialingpus* specimens from the Cretaceous of the Ordos Basin and those of the Jurassic Penglaizhen Formation is the larger digit divarication in the Cretaceous taxon. This is the fourth record of *Jialingpus* in China and the second in Cretaceous strata, with the first being those from the Huangyangquan locality in Xinjiang, China.

© 2014 Elsevier B.V. and Nanjing Institute of Geology and Palaeontology, CAS. All rights reserved.

Keywords: Early Cretaceous; Non-avian theropod tracks; Ordos Basin; Luohe Formation; Jialingpus

1. Introduction

1.1. Vertebrate tracks from the Ordos Basin

The Ordos Basin is the second largest sedimentary basin in China, spreading across Shaanxi, Gansu, and Shanxi provinces

* Corresponding author. Tel.: +010 8232 1827. E-mail address: xinglida@gmail.com (L.D. Xing).

as well as the Ningxia and Inner Mongolia autonomous regions. It includes deposits of Jurassic and Early Cretaceous ages. A large number of body fossils are known from the Lower Cretaceous strata. The invertebrate fauna includes ostracods and estherians (*Cypridea, Eosestheria*) (Ma, 1998); the vertebrate fauna includes the fishes *Lycoptera* and *Sinamia* (Ma, 1998), the turtles *Ordosemys* (Brinkman and Peng, 1993a) and *Sinemys* (Brinkman and Peng, 1993b), the choristodere *Ikechosaurus* (Brinkman and Dong, 1993), the pterosaur *Huanhepterus* (Dong, 1982), the dinosaurs *Psittacosaurus* (Russell

¹⁸⁷¹⁻¹⁷⁴X/\$ – see front matter © 2014 Elsevier B.V. and Nanjing Institute of Geology and Palaeontology, CAS. All rights reserved. http://dx.doi.org/10.1016/j.palwor.2013.12.001

and Zhao, 1996), *Sinornithoides* (Russell and Dong, 1993), as well as stegosaurs (Dong, 1993), and the bird *Otogornis* (Hou, 1994).

Numerous Jurassic and Cretaceous vertebrate tracksites are also known from the Ordos Basin. The Chabu tracksites, discovered in the mid-west area of the basin, display thousands of sauropod, theropod and bird tracks from the Lower Cretaceous Jingchuan Formation (Lockley et al., 2002; Li et al., 2006, 2011). The Hailiutu tracksite from the north of the basin shows theropod, ornithopod, and crocodile tracks from the ?Lower–Middle Jurassic Shiguai Group (Li et al., 2010). Two Jurassic dinosaur tracksites were reported from the southwest margin of the Ordos Basin: the Shenmu tracksite (Teilhard de Chardin and Young, 1929; Kuhn, 1958; Li et al., 2012) in the northern area of Shaanxi Province, and the Tongchuan tracksite (Young, 1966) in centralwestern Shaanxi.

In 1935, three footprints (XYT7–9) were discovered by Mr. Zi-Feng Guo (a local peasant), near the Zhidang River, at Bawangzhuang Village (Xunyi County, Xianyang City, Shaanxi Province) (Fig. 1). In 1999, six footprints (XYT1–6) were found by Mr. Li-Xin Zhang (a local peasant) during the construction of a warehouse on a hill near his home, in Dijiaping Village, Xunyi County. All of these footprints were collected by the Xunyi Museum in December 2005 and March 2009, where they are currently curated. More recently, in May 2011, two of us (Li-Da Xing and Song-Mei Hu) were invited by the Xunyi Museum to study dinosaur tracks from the local museum, and during prospecting in the area, more tracks (described below as specimens DJP1–6) were discovered at exposures nearby.

1.2. Jialingpus yuechiensis material

Between 1940 and 2012, 63 tetrapod ichnospecies were erected based on Chinese type specimens. Lockley et al. (2013) reviewed these tracks and reduced the Jurassic theropod ichnotaxa among them from 23 to only 9 because most ichnogenera were considered subjective junior synonyms of Grallator and Eubrontes. Previous studies had already suggested this for some cases (Lockley et al., 2013 and references therein). However, all of these proposed synonymies affected Lower and Middle Jurassic theropod tracks, many of which were poorly preserved. In contrast to this overabundance of names, only three Late Jurassic theropod ichnogenera have been erected. Jialingpus is one of these, and was described based on several well-preserved tracks from the Upper Jurassic Penglaizhen Formation of Sichuan Province (Zhen et al., 1983, 1989; Yang and Yang, 1987). Lockley et al. (2013) retained Jialingpus as valid; nevertheless the ichnogenus is in need of detailed comparison with other ichnotaxa, and such an analysis is pending.

In recent years, *Jialingpus* was also reported from Middle Jurassic to Lower Cretaceous strata of other regions, including the Middle Jurassic of Morocco (Gierliński et al., 2009a), the Upper Jurassic of Poland and Spain (Gierliński et al., 2009b), the Lower Cretaceous Obernkirchen Sandstone of Germany (Gierliński et al., 2009b), and the Early Cretaceous Huangyangquan tracksites, Xinjiang, China (Xing et al., 2011). In this situation, and to allow for better comparisons, it is necessary to re-describe the holotype of *Jialingpus*; we did such a re-description in the systematics section below.

1.3. Institutional abbreviations

BNHM = Beijing Natural History Museum, Beijing, China; CU = University of Colorado Denver, USA; DJP = Dijiaping tracksite, Shaanxi, China; IVPP = Institute of Vertebrate Paleontology and Paleoanthropology, Beijing, China; MGCM = Moguicheng Dinosaur and Bizarre Stone Museum, Xinjiang, China; XY = Xunyi Museum, Shaanxi, China. CU specimens were transferred to the University of Colorado Museum of Natural History (UCM) in 2012.

2. Geological setting

Xunyi County is located in central-western Shaanxi Province (Fig. 1), and geologically belongs to the southern margin of the Ordos Basin, where the Lower Cretaceous was divided by Hao et al. (1986) into the lower part of the Luohe Formation and the Huanhe-Huachi Formation, the upper part of the Luohandong Formation and the Jingchuan Formation (Fig. 2). Wu et al. (2007) subsequently recognized the Yijun Formation as an additional Lower Cretaceous unit below the Luohe Formation. The Ejinhoro Formation (Li et al., 2006), although Wu et al. (2007) have also interpreted the Ejinhoro Formation as pertaining to the Huanhe-Huachi Formation.

The Dijiaping tracksite (GPS: $35^{\circ}15'36''$ N, $108^{\circ}36'4''$ E) was discovered in the Luohe Formation, in Dijiaping Village, Malan Town, Xunyi County (Fig. 1). The stratum containing the fossils has large cross-stratifications, which are typical for the formation (Ma, 1998). The tracks are preserved on brown-red sandstone associated with large mud cracks, ripple marks, and invertebrate traces. The Luohe Formation is approximately 200 to 500 m thick, and accounts for 2/3 of the surface area of this basin. It notably includes alluvial facies grit or weathered sandstone and fish remains (*Lycoptera*, Actinopterygii) (Yang et al., 2008).

The Bawangzhuang tracksite (Fig. 1) was discovered 28 km to the west of Bawangzhuang Village (Qiupotou Town, Xunyi County). The site had been lost after its discovery in 1935, and the precise location of the original find cannot be determined. However, the stratigraphy of the Zhidang River bank and the presence of fuchsia-colored siltstones similar to the slab in which the Bawangzhuang tracks were preserved indicates that it was probably also recovered from the Luohe Formation. Abundant invertebrate traces co-occur with the Bawangzhuang tracks.

3. Systematic ichnology

3.1. Dijiaping tracksite

Material. Six complete natural casts on three slabs without counterparts were given the field identification numbers DJP1–6 (Figs. 3–5; Table 1). These original tracks were not collected and are still in situ. Additionally, six natural casts on a single slab

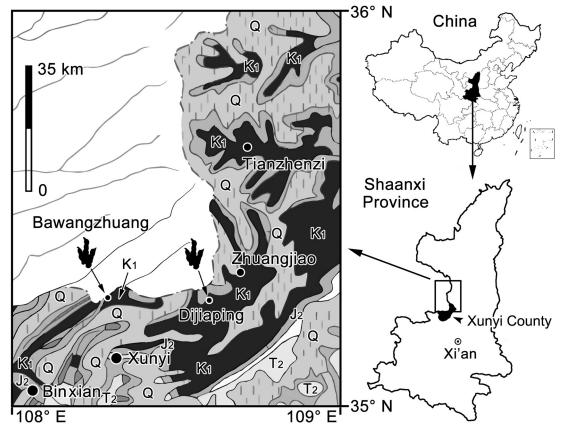


Fig. 1. Location of the Dijiaping and Bawangzhuang track localities (indicated by the footprint icon) in Shaanxi Province, China.

Table	1
Table	1

Measurements (in cm) of	<i>lialingpus</i> tracks from China.
-------------------------	--------------------------------------

Specimen	ML	MW*	LD I	LD II	LD III	LD IV	II–III	III–IV	II–IV	ML/MW	М
DJP1	11.1	8.1	_	5.0	7.6	5.1	38°	30°	67°	1.4	0.63
DJP2	11.1	8.6	-	5.4	6.5	5.6	37°	33°	70°	1.3	0.60
DJP3	_	_	-	-	9.0	7.6	_	_	-	-	-
DJP4	17.1	11.7	-	8.0	12.7	7.5	30°	30°	60°	1.5	0.64
DJP5	15.7	14.8	-	9.3	9.5	11.6	42°	26°	68°	1.1	-
DJP6	14.0	_	-	-	8.8	7.0	_	27°	-	-	-
XYT1	12.6	8.8	-	5.9	9.7	7.0	37°	25°	62°	1.4	0.54
XYT2	11.6	9.3	-	5.8	7.9	6.4	38°	30°	68°	1.2	0.62
XYT3	13.8	_	-	-	8.6	4.8	_	27°	-	-	-
XYT4	>13.9	11.5	-	>9.4	>12.3	>7.5	_	_	-	-	-
XYT5	13.3	11.2	-	5.2	7.7	6.9	35°	33°	67°	1.2	-
XYT6	10.7	7.5	-	4.0	7.4	4.9	33°	27°	60°	1.4	-
XYT7	15.4	11.3	-	6.4	10.1	7.2	39°	26°	65°	1.4	0.68
XYT8	14.1	12.4	-	7.4	9.6	9.0	37°	30°	67°	1.1	0.56
XYT9	14.1	_	-	>2.9	9.7	6.8	_	28°	-	-	-
BNHM-SCFP 11	21.0	13.5	-	12.0	15.2	10.8	21°	27°	48°	1.6	0.70
BNHM-SCFP 21	19.7	10.5	4.7	8.4	13.9	8.0	22°	25°	47°	1.9	0.82
BNHM-SCFP 24	20.0	10.3	3.5	8.4	13.0	8.4	19°	28°	47°	1.9	0.75
IVPP DT 1	15.1	8.8	-	7.6	9.6	6.9	24°	32°	56°	1.7	0.75
IVPP DT 2	20.7	11.5	-	11.8	14.3	9.6	23°	21°	44°	1.8	0.93
IVPP DT 3	>17.2	10.8	-	10.5	13.0	9.2	23°	22°	45°	-	0.74
CU 199-31b	18.1	11.8	-	8.7	12.0	10.1	28°	22°	50°	1.5	-
CU 199-32	10.8	6.1	-	5.3	7.0	5.7	19°	28°	47°	1.8	-
CU 199-33	17.8	11.9	-	10.4	11.2	7.1	23°	21°	44°	1.5	-
CU 199-36	9.7	5.5	-	5.2	7.4	5.1	22°	25°	47°	1.8	0.76

Abbreviations: ML: maximum length; MW: maximum width*; LD I: length of digit I; LD II: length of digit II; LD III: length of digit III; LD IV: length of digit IV; II–III: angle between digits II and III; III–IV: angle between digits II and IV; III–IV: angle between digits II and IV; M: mesaxony (length/width ratio for the anterior triangle). * measured as the distance between the tips of digits II and IV.

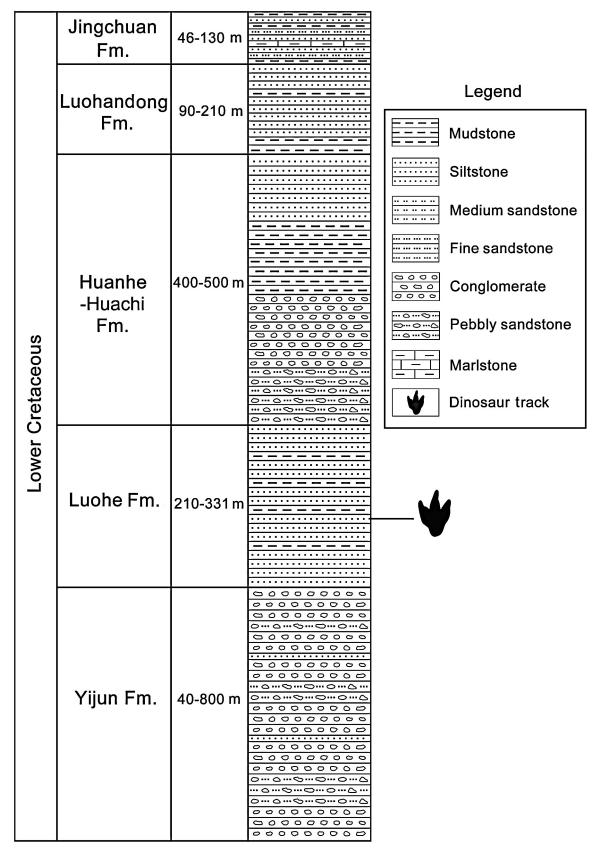


Fig. 2. Lower Cretaceous stratigraphy of Xunyi County, Shaanxi Province, China (based on Ma, 1998) with the position of the track-bearing horizon.




Fig. 3. Photograph of Dijiaping specimens DJP1-3.

were collected by the Xunyi Museum, and cataloged as XYT1–6 (T = theropod) (Figs. 4, 5; Table 1).

Locality and horizon. Dijiaping tracksite, Xunyi County, Xianyang City, Shaanxi Province, China. Luohe Formation, Lower Cretaceous. **Description.** These twelve tracks are preserved on four slabs without counterparts. Mud cracks and invertebrate traces are also present, especially on the slab containing specimens DJP1–3 (Fig. 3). Aside from specimen DJP3, tracks are generally similar in morphology. Their size ranges between 10.7 cm and 17.1 cm in length, and between 7.5 cm and 14.8 cm in width. DJP1, 2, 4–6 and XYT1–6 are small-sized and tridactyl. The length:width (L/W) ratios range between 1.1 and 1.5. All of these tracks are isolated, lacking evidence of distinct trackways.

DJP4 is the biggest and best-preserved of these tracks. The impression of digit III is directed anteriorly and is the longest, whereas that of digit II is shorter than digit IV. Digit II possesses two digit pad traces; the impression of distal pad 2 is shallower due to weathering. Digits III and IV have three phalangeal pad traces, but although the margins of the first (proximal) pad are clear, the borders between pads 2 and 3 are more difficult to distinguish. Claw marks are sharp. The metatarsophalangeal area, where preserved, is positioned in line with the long axis of digit III in all tracks from the Dijiaping tracksite. Especially in the more complete specimens DJP1, DJP4, XYT1, and XYT2, two distinct metatarsophalangeal pad traces can be seen: a smaller one behind digit II and another larger one continuous with digit IV. There is a distinct metatarsophalangeal pad trace behind digit II which is oval in shape, and connected to the trace of the first pad of digit II via a short inter-pad space. This is the general position in which one would expect to find the trace of digit I (hallux) if present. It is tempting to interpret this part as the base or attachment of the hallux; however, as discussed below, it probably represents the metatarsophalangeal pad of digit II. The trace of the metatarsophalangeal pad of digit IV is extended proximally and round and blunt distally where it is connected to the first pad of the third digit by a large inter-pad space. The divarication angle between digits II and III is almost equal to the one between digits III and IV.

Specimens DJP1, DJP2, XYT1, and XYT2 are slightly smaller than DJP4, yet their overall morphologies are very similar. The divarication angles between the traces of digits II and IV of these tracks range between 61.8° and 69.8° , the divarication angles between digits II and III being much larger than those between digits III and IV. These tracks lack the inter-pad space connecting the traces of the metatarsophalangeal region with the proximal ends of digits II and III, which could be due to individual variation, the consistency of the substrate, or the lighter weights of the smaller track makers leaving shallower tracks. XYT3-6 are poorly preserved and shallower than XYT1 and XYT2. The divarication angle between the traces of digits II and III is significantly larger in DJP5 than in other tracks, which may have been influenced by a mud crack affecting the second digit. DJP6 and XYT3 are incomplete, both revealing poorly preserved impressions of digit II, represented only by faint traces. DJP3 is only preserved with two parallel digit impressions (III and IV), of which digit IV possesses four discernible digit pads, whereas those of digit III are indistinct. Both of these digit traces reveal sharp claw marks.

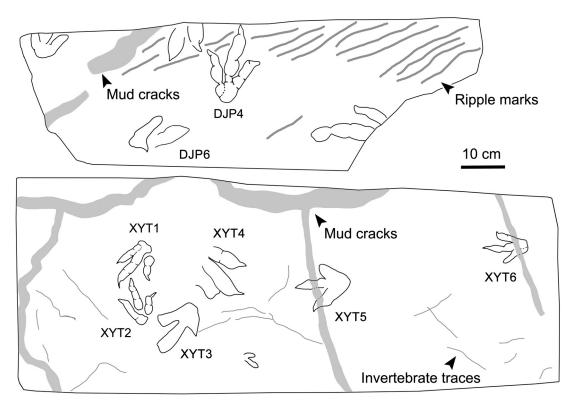


Fig. 4. Outline drawings of slabs with Dijiaping specimens DJP4 and 6 and XYT1-6.

3.2. Bawangzhuang tracksite

Material. Three complete natural casts on a single slab cataloged as XYT7–9 (Figs. 6, 7; Table 1).

Locality and horizon. Bawangzhuang tracksite, Xunyi County, Xianyang City, Shaanxi Province, China. Luohe Formation, Lower Cretaceous.

Description. All three tracks were preserved on a single slab associated with invertebrate traces. Their sizes range between 14.1 cm and 15.4 cm in length and 11.3 cm and 12.4 cm in width. XYT7 and XYT8 constitute a single pace (42 cm), and both are very similar to DJP4 in morphology. As in the latter, they show the characteristic metatarsophalangeal area in line with digit III consisting of a small metatarsophalangeal pad II and a large metatarsophalangeal pad IV separated by a crease. The divarication angles between digits II and IV range between 65.4° and 67.0°, with the divarication angles between digits III and IV. Specimen XYT9 is poorly preserved, but shares the same morphological characteristics as those of the other tracks.

3.3. Re-description of the type material of Jialingpus yuechiensis

Saurischia Seeley, 1888 Theropoda Marsh, 1881 *Jialingpus* Zhen et al., 1983

Amended diagnosis. Small- to medium-sized functionally tridactyl theropod tracks, with a hallux trace being occasionally present and with a phalangeal pad formula (including metatarsophalangeal pads II and IV) of 2-3-3-4-x and x-3-3-4-x respectively, if a hallux trace is absent. The L/W ratio ranges between 1.1 and 1.9, the divarication angles range between 44° and 70° , and the mean L/W ratio of the anterior triangle ranges between 0.70 and 0.93. An elongate and swollen metatarsophalangeal area consists of a larger metatarsophalangeal pad of digit IV and a smaller, medial metatarsophalangeal pad behind digit II, likely belonging to digit II. The proximal (metatarsophalangeal) area of the footprint is larger than any individual digital pad trace.

Type ichnospecies. *Jialingpus yuechiensis* Zhen et al., 1983. Type locality and horizon. Yuechi County, Guang'an City, Sichuan Province, China. Penglaizhen Formation, Upper Jurassic.

Amended diagnosis. As for the ichnogenus.

Description. Specimens of *Jialingpus yuechiensis* (Fig. 8) are currently curated in the Beijing Natural History Museum (BNHM), the Chongqing Natural History Museum, and the Institute of Vertebrate Paleontology and Paleoanthropology (IVPP) in Beijing. Casts of some well-preserved specimens, including the holotype, which were formally in the University of Colorado Denver collection, are now kept at the University of Colorado Museum of Natural History (UCM), USA.

All in all 41 tracks and a possible tail trace were discovered in July 1982 by Ming Zhao (Science and Technology Committee, Yuechi County). After Zhao's report, the technicians from the IVPP selected and collected three of the best-preserved ones. DT (= dinosaur track, IVPP) 1 and 2 were extracted on the same slab, while DT 3 was collected on a different one. Later, researchers

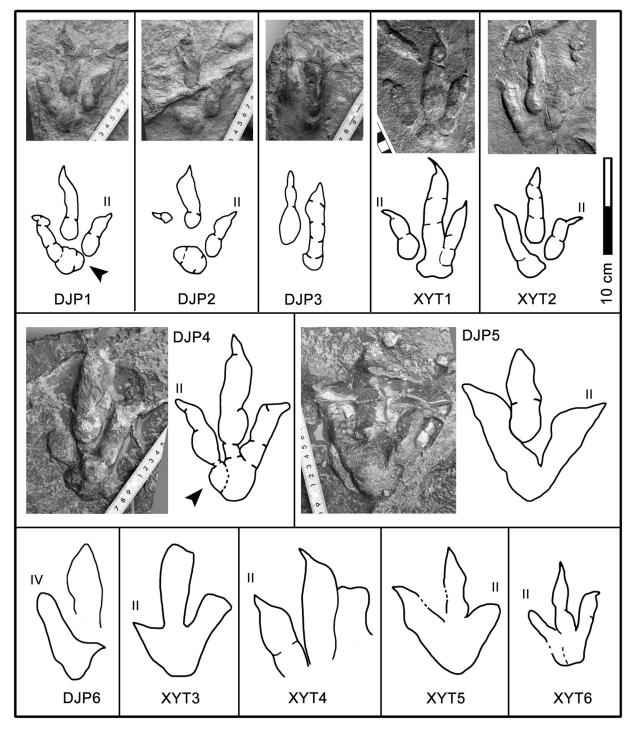


Fig. 5. Photographs and outline drawings of Dijiaping specimens DJP1-6 and Bawangzhuang specimens XYT1-6.

and technicians from the BNHM collected the remaining 38 tracks and the possible tail trace; the track-bearing slabs are numbered as BNHM-SCFP 1–25. Arguably, the IVPP specimens are better preserved than the BNHM specimens; however, the only available description of the IVPP specimens is a brief account by Xing et al. (2011). The lead authors (Li-Da Xing and Martin G. Lockley) have studied the specimens and casts curated in the IVPP and CU, as well as the better-preserved specimens from the BNHM.

The holotype of *Jialingpus yuechiensis* is BNHM-SCFP 24 (cast: CU 199-34). It is a unique specimen, with an elongated metatarsal impression (14.8 cm in length) and a well-preserved digit I. Digit I is represented by two digital pad traces, of which the first (proximal) one is longer than the second. Digital pad formulas are 2-3-3-4-x and x-3-3-4-x respectively, if a hallux trace is absent. We emphasize, that throughout this paper and contrary to the practise in other studies, we included the trace of the metatarsophalangeal pad II which is very small but mostly




Fig. 6. Photograph of slab with Bawangzhuang specimens XYT7-9.

visible in *Jialingpus*. Digit IV is elongated, proximally running into the impression of the metatarsus. The attachment of digit I is positioned slightly posterior to the metatarsophalangeal area. Digit III preserves a sharp claw mark, and scale scratch lines were observed in digits I and II, and in the elongate metatarsal impression. The scratch lines of digit I average 1 mm in width, with a density of about 6 lines per centimeter. The scale scratch

lines of digit II are 0.8 mm wide on average, with a density of 9 to 10 lines per centimeter. The scratch lines of the metatarsal impression are indiscernible.

The imprints seen in BNHM-SCFP 21 probably include digit I and a partial metatarsal impression. As in BNHM-SCFP 24, the supposed digit I imprint is located proximal to, or behind, digit II close to the medial side of the metatarsophalangeal pad II, a position that indicates a narrow configuration of digits along their base. In the imprint this might occasionally cause the fusion of pad traces in this region. Thus, in the tridactyl variants lacking a distinct digit I, the small pad behind digit II could also represent small coalesced portions of the metatarsophalangeal pad II and the proximal hallux.

IVPP DT 2, the best-preserved topotype of Jialingpus yuechiensis, lacks an elongated metatarsal impression. Digit III is longest, and digit IV shortest in this tridactyl track. Digits II-IV respectively have 3, 3, and 4 digital pads, among which the first digital pad of digit II is larger in comparison with the first digital pad of digit III. IVPP DT 2 has two distinct metatarsophalangeal pad traces; the smaller, behind digit II likely belongs to digit II and the larger to digit IV. In fact the holotype is morphologically different from the other paratypes in the sample. In any event, the smaller pad proximal to digit II is situated close to or just anterior to the point where the trace of digit I is located in the afore-described specimens (BMNH-SCFP 21 and 24). The metatarsophalangeal pad trace of digit IV is located in line with the long axis of digit III. The metatarsophalangeal pad trace behind digit II (representing digit II) is slightly damaged, but it is generally oval in shape, and connected to the trace of

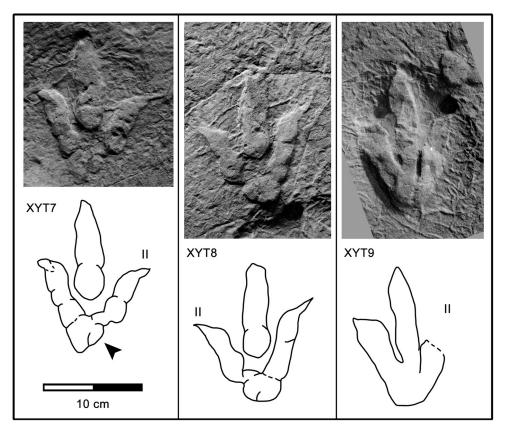


Fig. 7. Photographs and outline drawings of Bawangzhuang specimens XYT7-9.

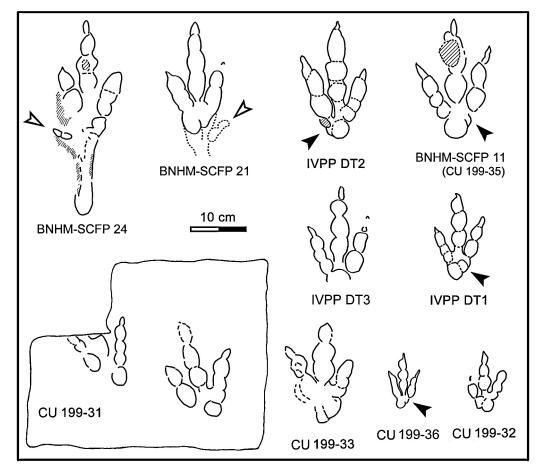


Fig. 8. Jialingpus tracks from Sichuan Province. White arrows indicate digit I trace; black arrows indicate small semicircular metatarsophalangeal pad on the medial side of the metatarsal phalangeal area.

the first pad of digit II via a short inter-pad space. A distinct space was observed between the metatarsophalangeal pad and the first digital pad of digit IV. Digit II preserves the largest claw mark (3.6 cm long), whereas that of digit IV is smaller (2.4 cm long), and the claw mark of digit III is the smallest (0.9 cm long).

BMNH-SCFP 11 (CU 199-35) is similar to IVPP DT 2, and also well-preserved. It also shows two distinct metatarsophalangeal pad traces. IVPP DT 1 is smaller, but otherwise morphologically identical to DT 2, aside from a relatively more pronounced metatarsophalangeal pad of digit II. The crease separating the two metatarsophalangeal pads is located along the long axis of digit III. CU 199-36 is the smallest track, but the divarication angles of its digits and its anterior triangle are similar to those of other tracks, especially those of IVPP DT 1. The other specimens such as IVPP DT 3, CU 199-31, 32, and 33 are less well-preserved, although their morphological characteristics are consistent with those of the above-mentioned tracks.

The mean divarication angle between digits II and IV of the *Jialingpus yuechiensis* tracks is 48°, ranging between 44° and 56°, and the divarication angles between digits III and IV are generally larger than those between digits II and III. The imprints have a mean L/W ratio of 1.7 (N=9), and the mean L/W ratio of the anterior triangle is 0.78 (N=7), indicating moderate mesaxony, unlike the somewhat stronger mesaxony typical of *Grallator* type tracks (Lockley, 2009).

The track orientations in the type sample of *Jialingpus yuechiensis* are irregular (Zhen et al., 1983, fig. 4). Only two pairs of footprints represent possible steps, for one of which the average length of the two footprints is 19 cm for a step length of 68 cm, while the corresponding measurements for the other pair of tracks are 10 cm and 54 cm, respectively (Zhen et al., 1983).

3.4. Comparison and discussion of Jialingpus yuechiensis

Jialingpus tracks have well-defined digital pad impressions, and are the most distinctive Late Jurassic tracks reported from China, as well as representing the largest and best preserved sample available for analysis. Because of the presence of hallux and metatarsal traces, Zhen et al. (1983, 1989) compared Jialingpus to Anomoepus, an ichnotaxon essentially known from the Lower Jurassic deposits of North America, Europe, and southern Africa and placed it in the ichnofamily Anomoepodidae. However, Jialingpus rather resembles the Early Jurassic Grallator than Anomoepus, given the projection of the middle toe and mesaxony which is slightly stronger in Grallator but much weaker in Anomoepus. Gierliński (1994) treated Jialingpus as a junior synonym of Grallator. Lockley et al. (2003) also interpreted Jialingpus as a theropod track based on narrow divarication angles. Thus, the consensus is that in general morphology, *Jialingpus* tracks are of the *Grallator* morphotype and are similar to both *Grallator* and *Anchisauripus*. Lockley et al. (2013) considered *Jialingpus* as a valid ichnotaxon, based on the distinctively well-preserved pad, hallux, and metatarsal traces. These characters indicate that *Jialingpus* is similar to *Grallator* in some features but different from this ichnotaxon in others. The ichnotaxon is in need of detailed comparison with other ichnotaxa.

All Jialingpus specimens exhibit a strongly projecting middle digit III, but in contrast to the Eubrontes-Grallator-Anchisauripus plexus tracks, the metatarsophalangeal area is complex, large, elongate and located more centrally, behind digit III. Such a distinctive, centrally placed, swollen metatarsophalangeal area is a diagnostic feature of Jialingpus. It consists of a larger metatarsophalangeal pad behind digit IV and a smaller metatarsophalangeal pad behind digit II, which appears to be related to the location of digit I. Along with the hallux trace, this is a feature seen in Jialingpus but absent from Grallator. The metatarsophalangeal area is larger than any digit pad of the track. In the best-preserved specimens, a crease separates the small metatarsophalangeal pad region behind digit II and the larger region behind digit IV.

The metatarsophalangeal area is located behind the middle toe, possibly indicating a narrow arctometatarsalian arrangement of the metatarsals. A number of Cretaceous derived theropod groups have a 'pinched' metatarsal III resulting in the arctometatarsalian condition (Holtz, 1995), which probably increased their agility. This homoplasy suggests multiple adaptive pathways and adaptive advantages for predation and predator evasion (Snively et al., 2004).

The presence of a metatarsal impression and of a hallux imprint in the Jialingpus type specimen BNHM-SCFP 24 and in another track, interpreted as an anomoepodid-like manual print with 4-5 digits, led Zhen et al. (1983, 1989) to the conclusion that the tracks were similar to the Early Jurassic ornithischian tracks of Anomoepus Hitchcock, 1848. The alleged manual print BNHM-SCFP 2 is not convincingly associated with any pedal print of Jialingpus, and it does not look like a manus to us. The presence of a metapodium impression and the occurrence of the hallux imprint in a plantigrade footprint like BNHM-SCFP 24 cannot prove its ornithischian origin, nor can it justify an assignment to Anomoepus. Evidently, several other theropod ichnites have also been misinterpreted as ornithischian on the basis of the presence of a metapodium trace (see Gierliński, 1994, 1996). In fact, theropods possessed metapodia that could be registered while sitting, traveling across soft substrates or otherwise crouching. The idea that only Anomoepus displays elongate metatarsal traces has persisted for historical reasons, owing to the original descriptions (Hitchcock, 1848). However, it is now clear that theropod tracks with metatarsal traces are as common as Anomoepus, if not more so (Kuban, 1989; Lockley et al., 2003; Gierliński et al., 2009b).

In their general morphology, *Jialingpus* footprints, with their highly projecting middle toe and tulip-like shape, strongly resemble the Early Jurassic ichnogenus *Grallator*. The digit length ratios of IVPP DT 2 are 1.58 (III/II) and 1.09 (III/IV).

These ratios are1.31 and 0.93, respectively, for BMNH-SCFP 11. Similar digit length ratios are observed among the Early Jurassic grallatorids (*Anchisauripus sillimani*: 1.45, 0.94; *Grallator parallelus*: 1.78, 1.14; Olsen et al., 1998). However, the morphology of *Jialingpus* differs from most other Jurassic–Cretaceous theropod tracks in its relatively widely divaricated digits and the larger, compound metatarsophalangeal region, as well as in the presence of a hallux, in some specimens. In comparison, *Grallator* does not have widely divaricated digits (10° – 30° , Olsen et al., 1998), and *Kayentapus* has similar widely divaricated digits but lacks a large, compound metatarsophalangeal region (Lockley et al., 2011).

Among Jurassic and Cretaceous theropod tracks, the association of widely divaricated digits and a large, metatarsophalangeal region seen in *Jialingpus* is similar to the Early Cretaceous ichnites known from Asia (Matsukawa et al., 2005) and North America (unpublished data), which Matsukawa et al. (2005) named *Asianopodus*. However, *Asianopodus* comprises medium-sized footprints, 27–30 cm in length according to Matsukawa et al. (2005), which are clearly larger than those of *Jialingpus* that are approximately 10–20 cm in length. In addition, the robust "heel" pad is more developed in *Asianopodus* than in *Jialingpus*, in which the small metatarsophalangeal portion behind digit II does not constitute a separate pad.

3.5. Comparisons among the Chinese examples of Jialingpus

Jialingpus tracks are also found in northeastern China. Fujita et al. (2007) described three different sizes of theropod tracks from the Tuchengzi Formation (Upper Jurassic), Sijiaban, Beipiao City, Liaoning Province, China. For the well-preserved tracks B1 and C14, the L/W ratios are similar at 1.7 and 1.8, and the L/W ratios of the anterior triangle are 0.5 and 0.55. However, both B1 and C14 have a distinctively swollen metatarsophalangeal area, positioned in line with the long axis of digit III, which makes B1 and C14 more similar to *Jialingpus* than to *Grallator*. These tracks are different from *Jialingpus* in their lack of a small metatarsophalangeal pad behind digit II, but this can be an extramorphological feature related to substrate conditions and imprint depth.

Apart from Jialingpus from the Jurassic strata of the Sichuan Basin and Liaoning Province, Xing et al. (2011) reported cf. Jialingpus isp. from the Lower Cretaceous (Lower Layer of the Tugulu Group) Huangyangquan tracksites in Wuerhe District, Xinjiang. Among these, the well-preserved MGCM.H7 (Fig. 9) is consistent with the characteristics of Jialingpus: 14.9 cm long, a divarication angle between digits II and IV of 44°, and a phalangeal pad formula of x-3-3-4-x. The sub-ovoid metatarsophalangeal pad of digit IV lies nearly in line with the long axis of digit III, close to the proximal end of digit IV. The track also has a metatarsophalangeal area consisting of metatarsophalangeal pads IV and II. The latter is somewhat indistinct in these specimens, a feature that may reflect substrate consistency or the shallowness of the imprints. Thus, we here assign the Huangyangquan tracks to Jialingpus. Additionally, Jialingpus tracks were discovered at the Asphaltite tracksite in Wuerhe

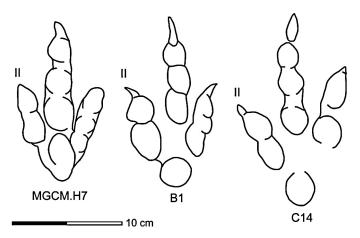


Fig. 9. *Jialingpus* tracks from Xinjiang Region (MGCM.H7; based on Xing et al., 2011) and from Liaoning Province (B1 and C14; based on Fujita et al., 2007).

District, near the Huangyangquan tracksite but in the Upper Layer of the Tugulu Group, among which were probable juvenile *Jialingpus* tracks (Xing et al., 2013a).

Interestingly, there is one significant difference between *Jialingpus* from the Late Jurassic and *Jialingpus* from the Early Cretaceous, which is that the divarication of digits of the former is generally less than that of the latter.

3.6. Comparison and discussion of the Xunyi specimens

The morphological characteristics of the tracks from the Dijiaping site are consistent with those of the Bawangzhuang site. Both are small tridactyl theropod tracks with a relatively large and slightly elongated metatarsophalangeal area located centrally behind the middle toe. This feature is also seen in the type material of *Jialingpus*.

The Dijiaping and Bawangzhuang tracks are here assigned to *Jialingpus* isp. based on: (1) a phalangeal pad formula of x-3-3-4-x, (2) a distinctive, swollen metatarsophalangeal area located centrally behind digit III that includes a large metatarsophalangeal pad of digit IV and a smaller metatarsophalangeal pad behind digit II. These characteristics are consistent with those of *Jialingpus* (Zhen et al., 1983; Gierliński et al., 2009a, b; Xing et al., 2011, 2013a). Furthermore, the digit length ratios of specimen XYT7 are 1.65 (III/II) and 1.02 (III/IV). The corresponding ratios of track DJP4 are, respectively, 1.68 and 0.97. Such digit length ratios are also consistent with those of *Jialingpus yuechiensis*. The imprints have a mean L/W ratio of 1.3 (N=10), and the mean L/W ratio of the anterior triangle is 0.61 (N=7), indicating moderate mesaxony, similar to, although slightly less than, that in *Jialingpus yuechiensis*.

The tracks reported here differ slightly from the *Jialingpus* type material in having wider digit divarication angles, similar to those of *Asianopodus* (Matsukawa et al., 2005). In *Jialingpus*, the angles between the traces of digits II and IV range between 44° and 52° , which contrasts with the divarication angles ranging between 59.5° and 69.8° in the Dijiaping and Bawangzhuang tracks. The small sample size and the lack of trackways make it difficult to discern systematic features across a significant

number of tracks, but the Dijiaping and Bawangzhuang tracks may represent a *Jialingpus* ichnospecies different from the Jurassic forms. On the other hand, *Asianopodus* represents medium-sized footprints (20–30 cm long), which are clearly larger than the material from Dijiaping and Bawangzhuang site.

The lengths of DJP1, DJP2, XYT1 and XYT2 range between 11.1 cm and 12.6 cm, XYT7 and XYT8 are 14.1 and 15.4 cm long, and DJP4 is 17.1 cm in length. In spite of this, their morphologies are consistent, which suggests that in different developmental stages, *Jialingpus* isp. did not significantly change its pes shape; allometry was not pronounced.

So far, at least six deinonychosaurian tracksites have been discovered in the Lower Cretaceous of Asia (Lockley et al., in press; Xing et al., 2013b). The most remarkable characteristic of deinonychosaurian tracks is their didactyly. The two parallel digits of DJP3 are typical of didactyl theropod tracks, such as Dromaeopodus from Shandong Province (Li et al., 2007) or Dromaeosauripus from Korea (Kim et al., 2008, 2012). DJP3 lacks an impression corresponding to the proximal portion of digit II, but is otherwise similar to Dromaeosauripus. However, Gaston et al. (2003) suggested that some poorly-preserved tridactyl tracks may lack the distal parts of digit II and become a "didactyl" variant. If this were the case for DPJ3, its morphology would still be unusual in that the two preserved digit impressions are nearly parallel. As DJP3 is morphologically unique among the discovered tracks, it is difficult to determine whether it represents an actual didactyl track, or an extramorphological variant created by a particular behavior of the track maker, by the influence of the substrate, or by a combination of both. Given the isolated occurrence of DJP3 among many tridactyl tracks, the latter interpretation is most parsimonious.

4. Conclusions

Jialingpus isp. from the Dijiaping and Bawangzhuang tracksites are the first record of this ichnogenus from central China. These footprints also enrich the Early Cretaceous dinosaur track record from the Ordos Basin. The discoveries extend the distribution of Jialingpus in China from Sichuan (Zhen et al., 1983) and Wuerhe, Xinjiang (Xing et al., 2011, 2013a) to the Shaanxi Province. Furthermore, it is the second record of Jialingpus in the Chinese Cretaceous strata after the reports from the Huangyangquan tracksites in Xinjiang, China. This suggests that the track-making taxon or taxa, small- to medium-sized, functionally-tridactyl theropods of similar foot structures, were widely distributed across China in space and time. The review given here suggests that *Jialingpus* is distinct from *Grallator* not only in the presence of a hallux (digit I) which, fortuitously, is characteristic of the holotype, but also in the presence of a large metatarsophalangeal area consisting of metatarsophalangeal pads II and IV separated only by a crease. The hallux in the holotype suggests the trackmaker possessed a relatively long digit I in comparison with the Grallator trackmaker. A review of the Sichuan Jialingpus and its relationships to forms such as Asianopodus will be the subject of future study. The "trackmaker" of Jialingpus might actually represent a large number of species, a possibility consistent with the wide geographic and temporal range of this ichnotaxon.

Acknowledgements

We thank Jerald D. Harris (Dixie State College, Utah, USA) and Jian-Jun Li (Department of Research, Beijing Museum of Natural History, Beijing, China) for their suggestions on an earlier version of the manuscript. Detailed revisions by Corwin Sullivan and David W.E. Hone greatly improved the final version and we are appreciative of their efforts. This research project was supported by Shaanxi Provincial Institute of Archaeology.

References

- Brinkman, D.B., Dong, Z.M., 1993. New material of *Ikechosaurus sunailinae* (Reptilia: Choristodira) from the Early Cretaceous Laohongdong Formation, Ordos Basin, Inner Mongolia, and the interrelationships of the genus. Canadian Journal of Earth Sciences 30, 2153–2162.
- Brinkman, D.B., Peng, J.H., 1993a. Ordosemys leios, n. gen., n. sp., a new turtle from the Early Cretaceous of the Ordos Basin, Inner Mongolia. Canadian Journal of Earth Sciences 30, 2128–2138.
- Brinkman, D.B., Peng, J.H., 1993b. New material of *Sinemys* (Testudines, Sinemydidae) from the Early Cretaceous of China. Canadian Journal of Earth Sciences 30, 2139–2152.
- Dong, Z.M., 1982. On a new pterosaur (*Huanhepterus quingyangensis* gen. et sp. nov.) from Ordos, China. Vertebrata PalAsiatica 20 (2), 115–121 (in Chinese, with English abstract).
- Dong, Z.M., 1993. A new species of stegosaur (Dinosauria) from the Ordos Basin, Inner Mongolia, People's Republic of China. Canadian Journal of Earth Sciences 30 (10), 2174–2176.
- Fujita, M., Azuma, Y., Lee, Y.N., Lu, J.C., Dong, Z.M., Noda, Y., Urano, K., 2007. New theropod tracksite from the Upper Jurassic Tuchengzi Formation of Liaoning Province, northeastern China. Memoir of the Fukui Prefectural Dinosaur Museum 6, 17–25.
- Gaston, R., Lockley, M.G., Lucas, S.G., Hunt, A.P., 2003. *Grallator*-dominated fossil footprint assemblages and associated enigmatic footprints from the Chinle Group (Upper Triassic), Gateway area, Colorado. Ichnos 10, 153–163.
- Gierliński, G., 1994. Early Jurassic theropod tracks with the metatarsal impressions. Przeglad Geologiczny 42, 280–284.
- Gierliński, G., 1996. Dinosaur ichnotaxa from the Lower Jurassic of Hungary. Geological Quarterly 40, 119–128.
- Gierliński, G.D., Menducki, P., Janiszewska, K., Wicik, I., Boczarowski, A., 2009a. A preliminary report on dinosaur track assemblages from the Middle Jurassic of the Imilchil area, Morocco. Geological Quarterly 53 (4), 477–482.
- Gierliński, G., Niedźwiedzki, G., Nowacki, P., 2009b. Small theropod and ornithopod footprints in the Late Jurassic of Poland. Acta Geologica Polonica 59 (2), 221–234.
- Hao, Y.C., Su, D.Y., Li, Y.G., Wang, N.W., 1986. The Chinese Cretaceous. The Geological Publishing House, Beijing, 301 pp. (in Chinese, with English abstract).
- Hitchcock, E., 1848. An attempt to discriminate and describe the animals that made the fossil footmarks of the United States, and especially of New England. Memoirs of the American Academy of Arts and Sciences, new series 3, 129–256.
- Holtz Jr., T.R., 1995. The acctometatarsalian pes an unusual structure of the metatarsus of Cretaceous Theropoda (Dinosauria: Saurischia). Journal of Vertebrate Paleontology 14, 480–519.
- Hou, L.H., 1994. A late Mesozoic bird from Inner Mongolia. Vertebrata PalAsiatica 32, 258–266 (in Chinese).
- Kim, J.Y., Kim, K.S., Lockley, M.G., 2008. New didactyl dinosaur footprints (*Dromaeosauripus hamanensis* ichnogen. et ichnosp. nov.) from the Early Cretaceous Haman Formation, south coast of Korea. Palaeogeography, Palaeoclimatology, Palaeoecology 262 (1–2), 72–78.

- Kim, J.Y., Lockley, M.G., Woo, J.O., Kin, S.H., 2012. Unusual didactyl traces from the Jinju Formation (Early Cretaceous, South Korea) indicates a new ichnospecies of *Dromaeosauripus*. Ichnos 19, 75–83.
- Kuban, G.J., 1989. Elongate dinosaur tracks. In: Gillette, D.D., Lockley, M.G. (Eds.), Dinosaur Tracks and Traces. Cambridge University Press, Cambridge, pp. 57–72.
- Kuhn, O., 1958. Die F\u00e4hrten der vorzeitichen Amphibien und Reptilien. Verlagshaus Meisenbach KG, Bamberg, 64 pp.
- Li, J.J., Bater, M., Zhang, W.H., Hu, B.L., Gao, L.H., 2006. A new type of dinosaur tracks from Lower Cretaceous of Chabu, Otog Qi, Inner Mongolia. Acta Palaeontologica Sinica 45, 221–234 (in Chinese, with English abstract).
- Li, R.H., Lockley, M.G., Makovicky, P.J., Matsukawa, M., Norell, M.A., Harris, J.D., Liu, M.W., 2007. Behavioral and faunal implications of Early Cretaceous deinonychosaur trackways from China. Naturwissenschaften 95, 185–191.
- Li, J.J., Bai, Z.Q., Lockley, M.G., Zhou, B., Liu, J., Song, Y., 2010. Dinosaur tracks in Wulatezhongqi, Inner Mongolia. Acta Geologica Sinica 84 (5), 723–742 (in Chinese, with English abstract).
- Li, J.J., Bai, Z.Q., Wei, Q.Y., 2011. On the Dinosaur Tracks from the Lower Cretaceous of Otog Qi, Inner Mongolia. Geological Publishing House, Beijing, 109 pp. (in Chinese, with English abstract).
- Li, J.J., Lockley, M.G., Zhang, Y.G., Hu, S.M., Matsukawa, M., Bai, Z.Q., 2012. An important ornithischian tracksite in the Early Jurassic of the Shenmu Region, Shaanxi, China. Acta Geologica Sinica (English Edition) 86 (1), 1–10.
- Lockley, M.G., 2009. New perspectives on morphological variation in tridactyl footprints: clues to widespread convergence in developmental dynamics. Geological Quarterly 53, 415–432.
- Lockley, M.G., Wright, J., White, D., Matsukawa, M., Li, J.J., Feng, L., Li, H., 2002. The first sauropod trackways from China. Cretaceous Research 23, 363–381.
- Lockley, M.G., Matsukawa, M., Li, J.J., 2003. Crouching theropods in taxonomic jungles: ichnological and ichnotaxonomic investigations of footprints with metatarsal and ischial impressions. Ichnos 10, 169–177.
- Lockley, M.G., Gierliński, G.D., Lucas, S.G., 2011. *Kayentapus* revisited: notes on the type material and the importance of this theropod footprint ichnogenus. New Mexico Museum of Natural History and Science, Bulletin 53, 330–336.
- Lockley, M.G., Li, J., Li, R.H., Matsukawa, M., Harris, J.D., Xing, L., 2013. A review of the tetrapod track record in China, with special reference to type ichnospecies: implications for ichnotaxonomy and paleobiology. Acta Geologica Sinica 87 (1), 1–20.
- Lockley, M.G., Harris, J.D., Li, R.H., Xing, L.D., van der Lubbe, T., in press. Two-toed tracks through time: on the trail of "raptors" and their allies. In: Richter, A., Manning, P. (Eds.), Dinosaur Tracks: Next Steps. Indiana University Press, Bloomington.
- Ma, R.H., 1998. Stratigraphy (Lithostratic) of Shaanxi Province. China University of Geosciences Press, Wuhan, 291 pp. (in Chinese).
- Marsh, O.C., 1881. Principal characters of American Jurassic dinosaurs. Part V. The American Journal of Science and Arts, series 3, 21, 417–423.
- Matsukawa, M., Shibata, K., Kukihara, R., Koarai, K., Lockley, M.G., 2005. Review of Japanese dinosaur track localities: implications for ichnotaxonomy, paleogeography and stratigraphic correlation. Ichnos 12, 201–222.
- Olsen, P.E., Smith, J.B., McDonald, N.G., 1998. Type material of the type species of the classic theropod footprint genera *Eubrontes*, *Anchisauripus*, and *Grallator* (Early Jurassic, Hartford and Deerfield Basins, Connecticut and Massachusetts, U.S.A.). Journal of Vertebrate Paleontology 18, 586–601.
- Russell, D.A., Dong, Z.M., 1993. A nearly complete skeleton of a new troodontid dinosaur from the Early Cretaceous of the Ordos Basin, Inner Mongolia, People's Republic of China. Canadian Journal of Earth Sciences 30, 2163–2173.
- Russell, D.A., Zhao, X.J., 1996. New psittacosaur occurrences in Inner Mongolia. Canadian Journal of Earth Sciences 33, 637–648.
- Seeley, H.G., 1888. On the classification of the fossil animals commonly named Dinosauria. Proceedings of the Royal Society of London 43, 165–171.
- Snively, E., Russell, A.P., Powell, G.L., 2004. Evolutionary morphology of the coelurosaurianarctometatarsus: descriptive, morphometric and phylogenetic approaches. Zoological Journal of the Linnean Society 142, 525–553.

198

- Teilhard de Chardin, P., Young, C.C., 1929. On some traces of vertebrate life in the Jurassic and Triassic beds of Shansi and Shensi. Bulletin of the Geological Society of China 3, 131–133.
- Wu, R.G., Zhou, W.P., Zhu, M.Q., Yu, D.G., Liu, Z.H., 2007. Uranium Geology Relation between the conversion of basin-dynamics in Early Cretaceous and sandstone type uranium mineralization in the north of Ordos basin. Uranium Geology 23 (4), 214–217 (in Chinese).
- Xing, L.D., Harris, J.D., Jia, C.K., Luo, Z.J., Wang, S.N., An, J.F., 2011. Early Cretaceous bird-dominated and dinosaur footprint assemblages from the northwestern margin of the Junggar Basin, Xinjiang, China. Palaeoworld 20, 308–321.
- Xing, L.D., Lockley, M.G., Klein, H., Zhang, J.P., He, Q., Divay, J.D., Qi, L.Q., Jia, C.K., 2013a. Dinosaur, bird and pterosaur footprints from the Lower Cretaceous of Wuerhe asphaltite area, Xinjiang, China, with notes on overlapping track relationships. Palaeoworld 22, 42–51.
- Xing, L.D., Li, D.Q., Harris, J.D., Bell, P.R., Azuma, Y., Fujita, M., Lee, Y., Currie, P.J., 2013b. A New Dromaeosauripus (Dinosauria: Theropoda)

ichnospecies from the Lower Cretaceous Hekou Group, Gansu Province China. Acta Palaeontologica Polonica 58 (4), 723–730.

- Yang, X.L., Yang, D.H., 1987. The Dinosaur Footprints from Mesozoic of Sichuan Basin. Sichuan Scientific and Technological Publishing House, Chengdu, 110 pp. (in Chinese).
- Yang, Y.Y., Zhang, Y.L., Hou, G.C., 2008. Depositional characteristics, lithologic facies distribution and evolution pattern of Cretaceous Artesian Basin in Ordos. Acta Geoscientia Sinica 29 (4), 405–413 (in Chinese).
- Young, C.C., 1966. Two footprints from the Jiaoping coal mine of Tungchuan, Shensi. Vertebrata PalAsiatica 10, 68–71.
- Zhen, S.N., Li, J.J., Zhen, B.M., 1983. Dinosaur footprints of Yuechi, Sichuan. Memoirs of Beijing Natural History Museum 25, 1–19 (in Chinese, with English abstract).
- Zhen, S.N., Li, J.J., Rao, C.G., Mateer, N.J., Lockley, M.G., 1989. A review of dinosaur footprints in China. In: Gillette, D.D., Lockley, M.G. (Eds.), Dinosaur Tracks and Traces. Cambridge University Press, Cambridge, pp. 187–197.